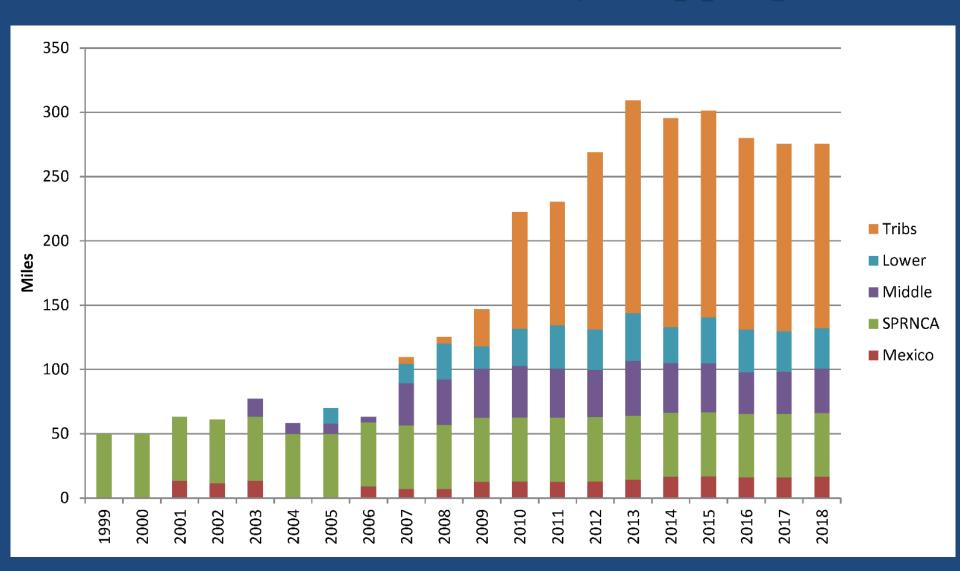








Growth of wet/dry mapping



San Pedro River Surface Water Extent June 2018

Overall survey

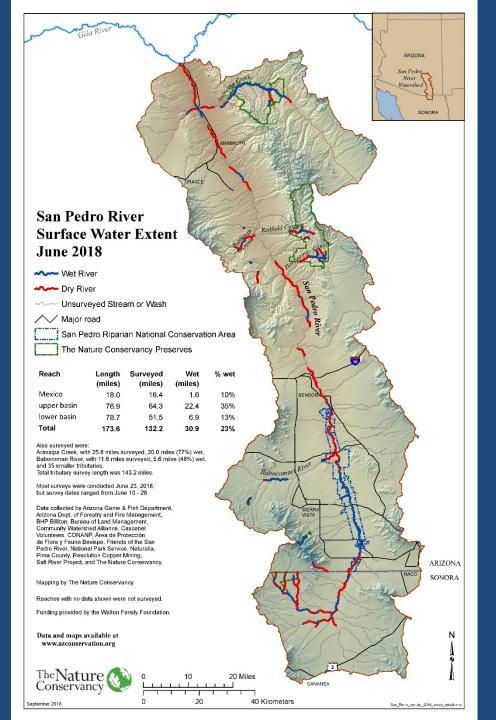
132 miles of mainstem 143 miles of tributaries

2017 survey: 130 and 145 miles

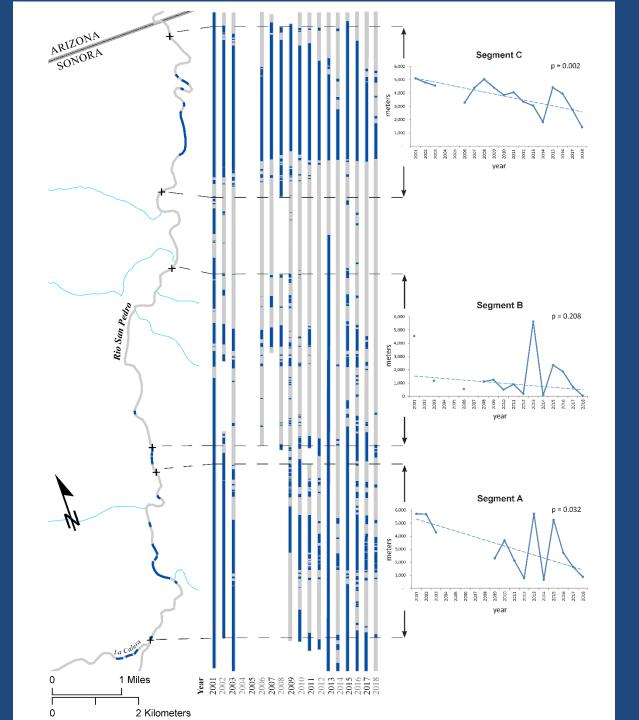
Surface water

31 miles of mainstem 45 miles of tributaries

2017 wet: 37 and 45 miles

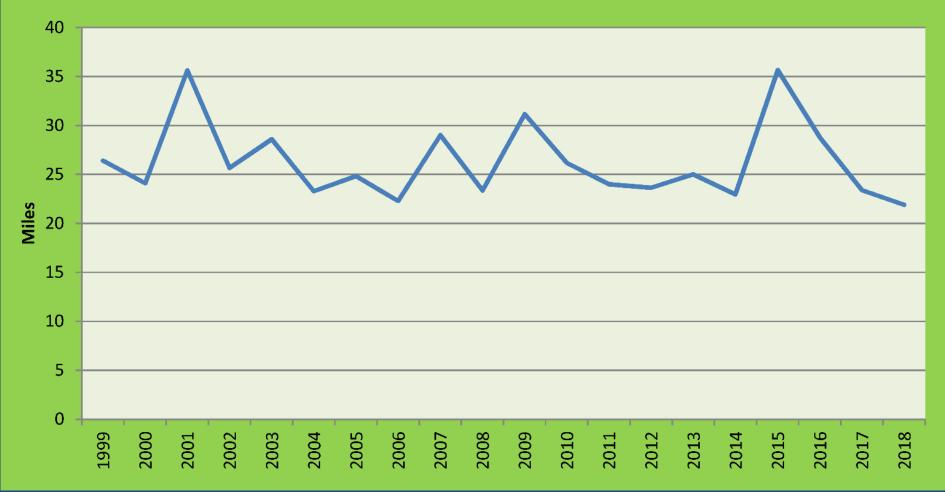


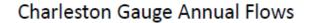
Rio San Pedro, Mexico

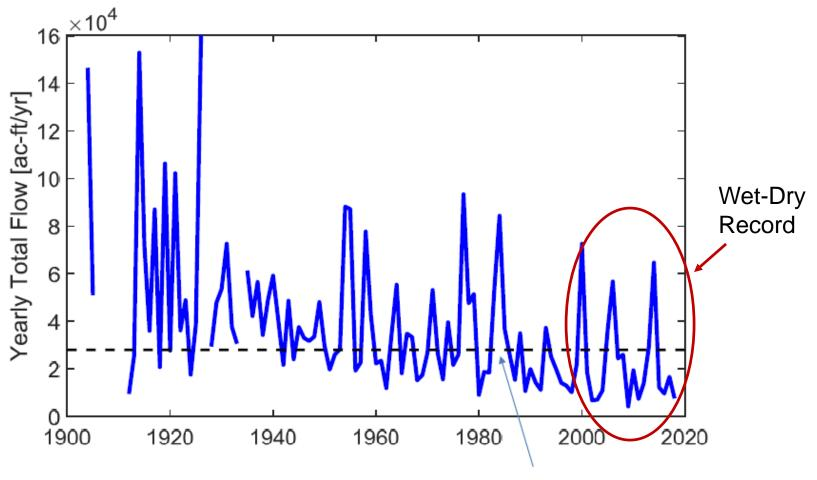








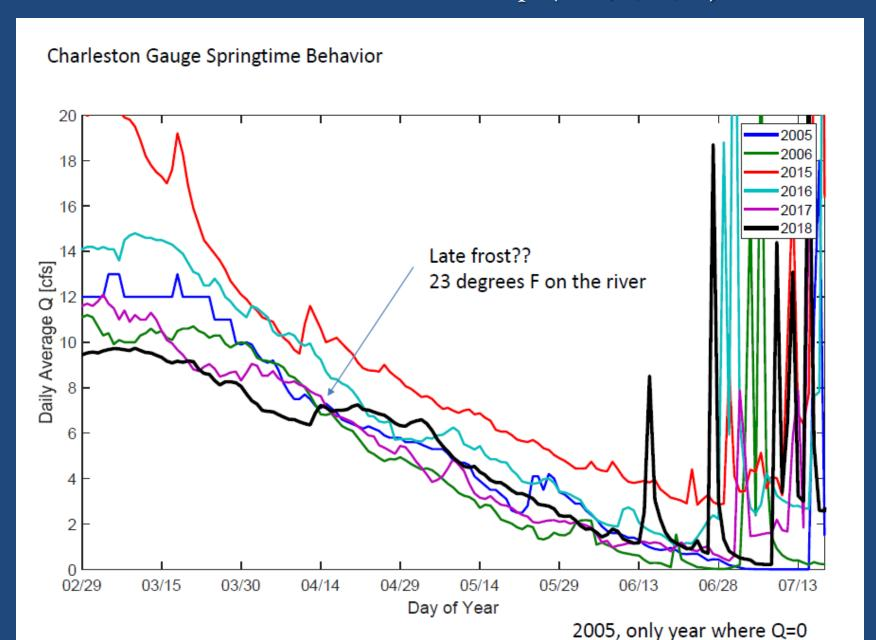


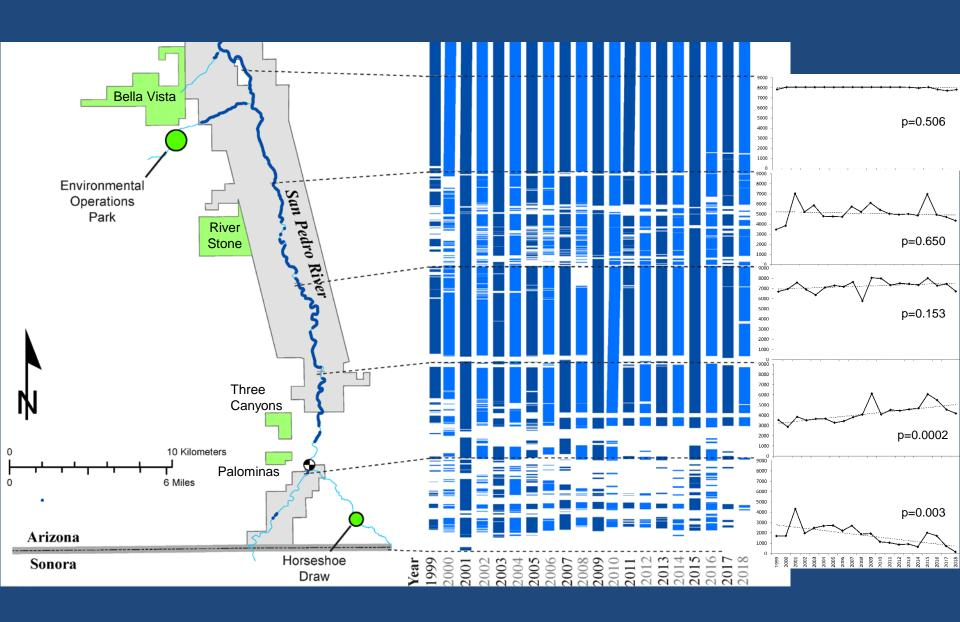


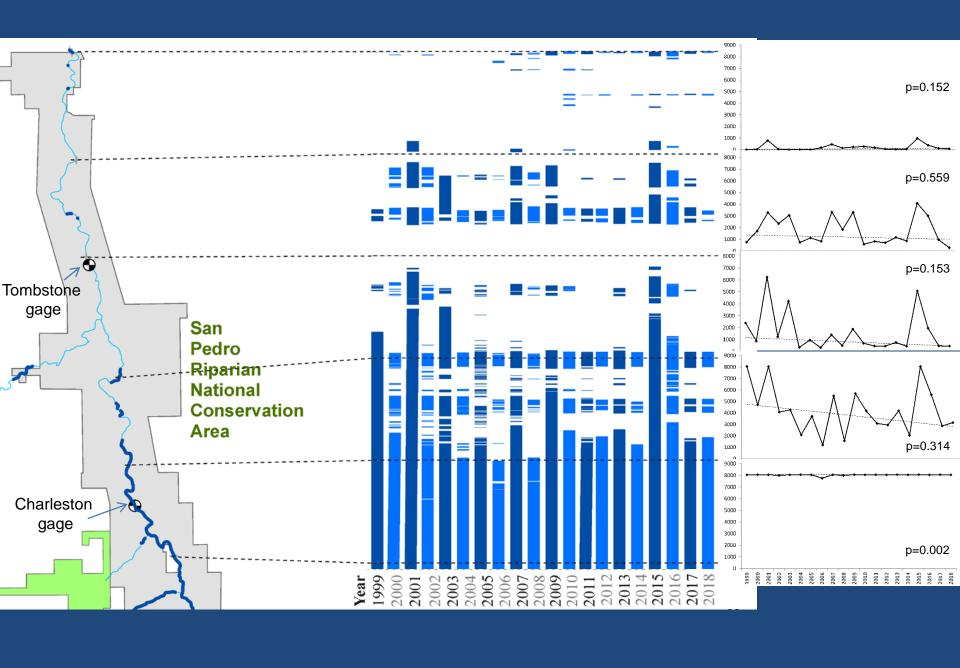
BLM SPRNCA's Claim Based on 1954-1988 Median Source: ADWR 2012 Report



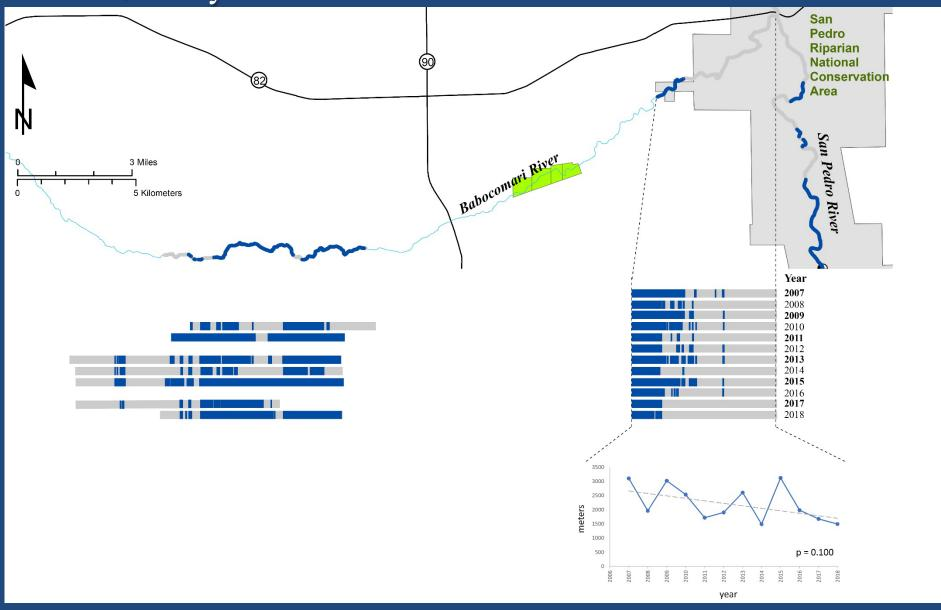
2018 San Pedro Low Flow Presentation Excerpt (ARS, 8/15/18) Presentation







Wet/Dry on Babocomari



Wet/Dry in Benson

